

Stonebrook Area Neighborhoods



Officer JR Nauseda

Phone: 847-599-7000 (24 hour)

Voicemail: 847-599-7157

Email: jnauseda@police.gurnee.il.us

Officer Shawn Gaylor

Phone: 847-599-7000 (24 hour)

Voicemail: 847-599-7124

Email: sgaylor@police.gurnee.il.us

Officer Dion Snyder

Phone: 847-599-7000 (24 hour)

Voicemail: 847-599-7105

Email: dions@police.gurnee.il.us







Stonebrook Area Neighborhoods



Mission Statement:

The primary purpose of our neighborhood watch program is to establish and maintain partnerships with residents throughout the community. The partnership will be rooted in two-way communication, periodic meetings, and information sharing.

The prevention of crime and furthering of community policing strategies are the primary goals of the program.







Stonebrook Area Neighborhoods

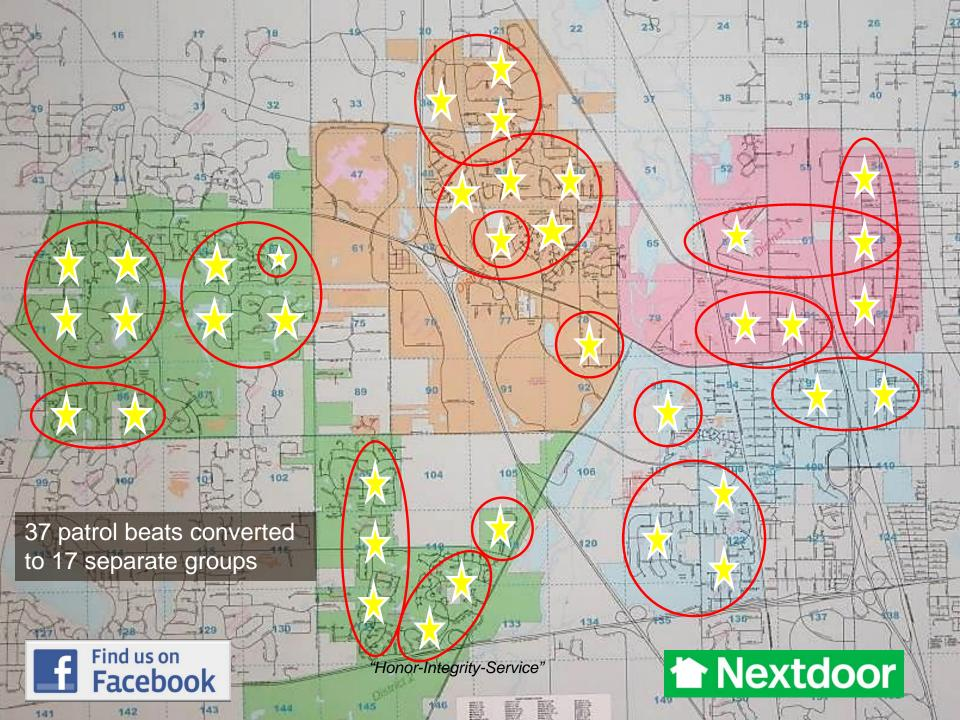


What Our Neighborhood Watch is Not

- Not a supplemental patrol force
- Not a vigilante group or mentality
- There are no citizen patrols
- Provides no shield for citizens to act on their own



























Patrol beat 59	2014	2015	2016	2017	2018	2019*	Totals	AVERAGE
Calls for Service	770	1009	962	842	744	432	4759	793
Auto Burglary	2	0	3	2	7	1	15	3
Criminal Damage to Prop	5	4	2	6	3	0	20	3
Criminal Defacement	0	0	0	0	0	0	0	0
Disturbance	0	3	1	3	2	3	12	2
Domestic Battery/Dispute	8	7	4	7	7	3	36	6
Fireworks	0	1	0	1	1	1	4	1
Mischievous Conduct	2	1	3	3	2	2	13	2
Reckless Driving	1	0	1	1	0	1	4	1
Residential Burglary	0	0	0	1	1	0	2	0
Suspicious person/auto	55	33	42	49	43	12	234	39
Traffic Crashes	26	26	28	32	32	18	162	27
Traffic Stops/Surveys	28	18	12	22	27	4	111	19
Theft	8	12	16	6	5	6	53	9
# of IUCR crimes	45	38	47	40	38	10	218	36
IUCR vs CFS %	6%	4%	5%	5%	5%	2%		5%
Village-wide								
Village-wide calls		71,800	·	·		62,683	•	
Village-wide IUCR	3,465	3,531	3,391	3,175	2,914	2,959	3,239	
Village-wide %	5%	5%	5%	5%	4%	5%	5%	

*Thru 06/30/2019





Part I Crimes	Part II Crimes
Aggravated Assault	Credit Card Fraud
Aggravated Battery	Criminal Damage to Property
Arson	Criminal Trespass to Property
Assault	Deceptive Practice
Auto Theft	Disorderly Conduct
Battery	Domestic or Simple Battery
Burglary	Drug Offenses
Burglary to Vehicle	Forgery
Criminal Sexual Assault	Identity Theft
Homicide	Interference with Officers
Retail Theft	Liquor Control Act
Robbery	Offenses Involving Children
Theft Over \$500	Other Offenses
Theft Under \$500	Sex Offenses
	Weapons Offenses

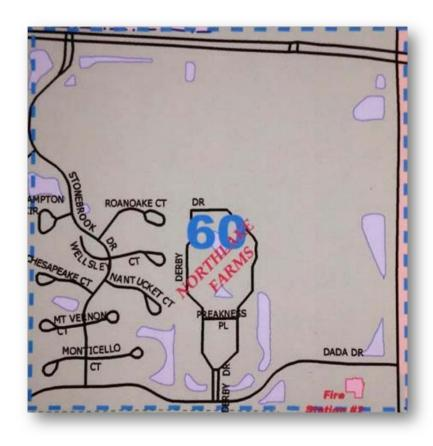
















Patrol beat 60	2014	2015	2016	2017	2018	2019*	Totals	AVERAGE
Calls for Service	3,350	3,791	3,511	3,469	3,302	1,973	19,396	3,233
Burglary to Vehicle	2	6	9	3	6	0	26	4
Criminal Damage to Prop	17	17	18	11	9	4	76	13
Criminal Defacement	0	0	0	1	1	0	2	0
Disturbance	18	12	14	9	13	12	78	13
Domestic Battery/Dispute	55	47	40	41	36	21	240	40
Fireworks	4	4	0	0	4	0	12	2
Mischievous Conduct	13	15	13	6	3	5	55	9
Reckless Driving	18	14	11	13	15	15	86	14
Residential Burglary	1	2	2	0	0	1	6	1
Suspicious person/auto	128	112	119	129	121	66	675	113
Traffic Crashes	246	269	279	308	242	128	1,472	245
Traffic Stops/Surveys	276	233	258	268	245	9	1,289	215
Theft	27	29	35	26	28	17	162	27
Calls @Northlake Farms	561	444	415	433	425	97	2,375	396
# of IUCR crimes	171	190	249	210	144	82	1,046	174
IUCR Reportable %	5%	5%	7%	6%	4%	4%		6%
Village-wide								
Village-wide calls	66,174	71,800	67,219	63,701	71,241	62,683	67,136	
Village-wide IUCR	3,465	3,531	3,391	3,175	2,914	2,959	3,239	
Village-wide %	5%	5%	5%	5%	4%	5%	5%	

*Thru 06/30/2019







Stonebrook Area Neighborhoods



Beat 60; 2019 Residential Addresses January 1 – June 30, 2019

Case #	Date	Time	Location	Offense Description
190024083	3/25/2019	20:57	68xx W MONTICELLO CT	BURGLARY
190041890	5/24/2019	17:56	68xx W MT VERNON CT	DOMESTIC BATTERY
190048641	6/13/2019	21:29	67xx E WELLSLEY CT	IDENTITY THEFT
190025745	3/31/2019	19:02	68xx HAMPTON CIR	RESIDENTIAL BURGLARY







Stonebrook Area Neighborhoods

Beat 60; 2019 Roadways January 1 – June 30, 2019

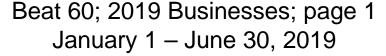


Case #	Date	Time	Location	Offense Description
190031514	4/20/2019	8:09	DADA DR / N HUNT CLUB RD	UNLAWFUL USE OF WEAPON
190005860	1/21/2019	17:02	ROUTE 132 / HUNT CLUB RD	DUIALCOHOL
190009204	2/2/2019	16:01	ROUTE 132 / STONEBROOK DR	NO DRIVERS LICENSE
190014621	2/21/2019	15:38	DADA DR / N HUNT CLUB RD	NO REGISTRATION
190000823	1/3/2019	23:05	ROUTE 132 / HUNT CLUB RD	SUSPEND, REVOKE LICENSE
190007278	1/26/2019	14:47	ROUTE 132 / HUNT CLUB RD	SUSPEND, REVOKE LICENSE
190008707	1/31/2019	23:47	ROUTE 132 / HUNT CLUB RD	SUSPEND, REVOKE LICENSE











Case #	Date	Time	Location	Offense Description
190021713	3/17/2019	17:06	6601 ROUTE 132	BATTERY
190000250	1/2/2019	1:19	6557 ROUTE 132	BURGLARY
190007338	1/26/2019	18:24	6525 ROUTE 132	CREDIT CARD FRAUD
190050884	6/20/2019	17:31	6525 ROUTE 132	CREDIT CARD FRAUD
190039884	5/18/2019	12:58	6509 ROUTE 132	CREDIT CARD FRAUD
190020798	3/14/2019	13:31	6641 ROUTE 132	CREDIT CARD FRAUD
190017645	3/3/2019	16:44	6533 ROUTE 132	CRIM DMG TO PROPERTY
190049036	6/14/2019	20:55	6601 ROUTE 132	DOMESTIC BATTERY
190027980	4/8/2019	11:35	6601 ROUTE 132	FORGERY
190007001	1/25/2019	16:43	6547 ROUTE 132	FRAUD
190026519	4/3/2019	11:39	6641 ROUTE 132	FRAUD
190008078	1/29/2019	13:09	6525 ROUTE 132	IDENTITY THEFT
190020838	3/14/2019	16:29	6601 ROUTE 132	IDENTITY THEFT
190025459	3/30/2019	17:26	6601 ROUTE 132	IN STATE WARRANT
190003067	1/11/2019	20:23	6585 ROUTE 132	JUVENILE
190044497	6/1/2019	12:03	6601 ROUTE 132	JUVENILE
190049005	6/14/2019	19:30	6523 ROUTE 132	MTR VEH THEFT
190020800	3/14/2019	13:34	6525 ROUTE 132	NO DRIVERS LICENSE
190027463	4/6/2019	12:22	6601 ROUTE 132	POSS CONTROLLED SUBSTANCE









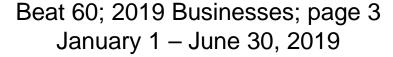


Case #	Date	Time	Location	Offense Description
190026808	4/4/2019	11:31	6525 ROUTE 132	RETAIL THEFT
190001060	1/4/2019	16:56	6601 ROUTE 132	RETAIL THEFT
190011739	2/11/2019	13:57	6601 ROUTE 132	RETAIL THEFT
190018178	3/5/2019	15:10	6601 ROUTE 132	RETAIL THEFT
190018263	3/5/2019	20:40	6601 ROUTE 132	RETAIL THEFT
190025170	3/29/2019	14:32	6601 ROUTE 132	RETAIL THEFT
190028709	4/10/2019	18:52	6601 ROUTE 132	RETAIL THEFT
190028716	4/10/2019	19:51	6601 ROUTE 132	RETAIL THEFT
190031020	4/18/2019	13:22	6601 ROUTE 132	RETAIL THEFT
190037434	5/10/2019	13:21	6601 ROUTE 132	RETAIL THEFT
190047636	6/10/2019	20:05	6601 ROUTE 132	RETAIL THEFT
190052204	6/24/2019	17:23	6601 ROUTE 132	RETAIL THEFT
190019074	3/8/2019	13:02	6601 ROUTE 132	RETAIL THEFT
190009446	2/3/2019	13:18	6655 ROUTE 132	RETAIL THEFT
190040748	5/21/2019	7:34	6625 ROUTE 132	RETAIL THEFT
190001939	1/8/2019	0:01	6509 ROUTE 132	RETAIL THEFT
190007332	1/26/2019	17:50	6509 ROUTE 132	RETAIL THEFT
190012915	2/15/2019	18:13	6509 ROUTE 132	RETAIL THEFT
190017592	3/3/2019	13:46	6509 ROUTE 132	RETAIL THEFT









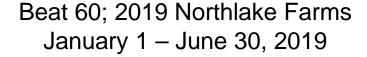


Case #	Date	Time	Location	Offense Description
190020323	3/12/2019	17:50	6509 ROUTE 132	RETAIL THEFT
190020326	3/12/2019	18:18	6509 ROUTE 132	RETAIL THEFT
190021340	3/16/2019	10:46	6509 ROUTE 132	RETAIL THEFT
190023402	3/23/2019	9:05	6509 ROUTE 132	RETAIL THEFT
190000708	1/3/2019	16:39	6601 ROUTE 132	RETAIL THEFT
190000786	1/3/2019	20:40	6601 ROUTE 132	RETAIL THEFT
190011805	2/11/2019	19:44	6601 ROUTE 132	RETAIL THEFT
190017661	3/3/2019	18:26	6601 ROUTE 132	RETAIL THEFT
190021414	3/16/2019	15:42	6601 ROUTE 132	RETAIL THEFT
190024876	3/28/2019	13:21	6601 ROUTE 132	RETAIL THEFT
190026919	4/4/2019	20:13	6601 ROUTE 132	RETAIL THEFT
190029287	4/12/2019	15:56	6601 ROUTE 132	RETAIL THEFT
190037772	5/11/2019	14:09	6601 ROUTE 132	RETAIL THEFT
190040953	5/21/2019	18:59	6601 ROUTE 132	RETAIL THEFT
190042566	5/26/2019	16:41	6601 ROUTE 132	RETAIL THEFT
190047571	6/10/2019	16:24	6601 ROUTE 132	RETAIL THEFT
190054229	6/30/2019	12:45	6601 ROUTE 132	RETAIL THEFT
190019089	3/8/2019	14:12	6517 ROUTE 132	RETAIL THEFT
190027528	4/6/2019	17:38	6509 ROUTE 132	THEFT \$500 AND UNDER
190039865	5/18/2019	12:01	6635 ROUTE 132	THEFT \$500 AND UNDER
190053212	6/27/2019	15:21	6521 ROUTE 132	THEFT \$500 AND UNDER
190030815	4/17/2019	20:05	6625 ROUTE 132	THEFT OF MISLAID PROPERTY











Case #	Date	Time	Location	Offense Description
190027104	4/5/2019	11:13	6756 DERBY DR	BATTERY
190026393	4/2/2019	21:05	6756 DERBY DR	CRIM DMG TO PROPERTY
190032383	4/23/2019	9:48	6756 DERBY DR	DISORDERLYCONDUCT
190026424	4/2/2019	23:14	6712 DERBY DR	DOMESTIC BATTERY
190048723	6/14/2019	4:27	6712 DERBY DR	IN STATE WARRANT
190047499	6/10/2019	13:04	6720 DERBY DR	IN STATE WARRANT
190051555	6/22/2019	20:04	6736 DERBY DR	JUVENILE
190029825	4/14/2019	14:28	6756 DERBY DR	OUT OF STATE WARRANT
190029190	4/12/2019	9:49	6756 DERBY DR	OUT OF STATE WARRANT
190035246	5/3/2019	11:45	6756 DERBY DR	THEFT \$500 AND UNDER
190005573	1/20/2019	16:26	6728 DERBY DR	THEFT MTR VEH PARTS















Patrol beat 73	2014	2015	2016	2017	2018	2019*	Totals	AVERAGE
Calls for Service	198	283	177	204	177	92	1,131	189
Burglary to Vehicle	1	0	0	5	0	1	7	1
Criminal Damage to Prop	3	3	2	2	1	0	11	2
Criminal Defacement	2	0	0	3	0	0	5	1
Disturbance	0	0	0	0	0	0	0	0
Domestic Battery/Dispute	1	2	4	1	3	1	12	2
Fireworks	0	3	0	0	0	0	3	1
Mischievous Conduct	2	6	1	1	1	0	11	2
Reckless Driving	0	0	0	0	0	0	0	0
Residential Burglary	0	1	0	0	1	0	2	0
Suspicious person/auto	18	9	7	15	16	5	70	12
Traffic Crashes	4	6	6	3	3	0	22	4
Traffic Stops/Surveys	71	81	27	15	16	23	233	39
Theft	1	2	1	5	0	0	9	2
# of IUCR crimes	8	9	11	20	6	2	56	9
IUCR Reportable %	4%	3%	6%	10%	3%	2%		5%
Village-wide								
Village-wide calls	66,174	71,800	67,219	63,701	71,241	62,683	67,136	
Village-wide IUCR	3,465	3,531	3,391	3,175	2,914	2,959	3,239	
Village-wide %	5%	5%	5%	5%	4%	5%	5%	

*Thru 06/30/2019







Stonebrook Area Neighborhoods



Beat 73; 2019 Crimes January 1 – June 30, 2019

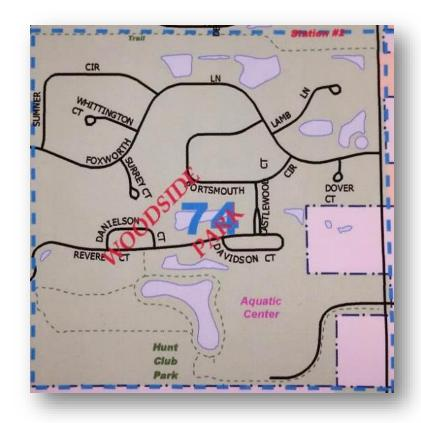
Offense#	Date	Time	Location	Offense Description
190050568	6/19/2019	17:18	70xx DADA DR	BURGLARY FRM MTR VEH
190009144	2/2/2019	12:22	11xx TYME CT	IDENTITY THEFT















Patrol beat 74	2014	2015	2016	2017	2018	2019*	Totals	AVERAGE
Calls for Service	386	511	436	350	438	259	2,380	397
Burglary to Vehicle	5	0	2	2	2	3	14	2
Criminal Damage to Prop	2	6	1	0	0	0	9	2
Criminal Defacement	0	1	0	0	0	0	1	0
Disturbance	0	0	0	0	1	0	1	0
Domestic Battery/Dispute	0	2	1	0	1	0	4	1
Fireworks	0	0	1	2	0	0	3	1
Mischievous Conduct	3	7	2	1	1	0	14	2
Reckless Driving	0	0	0	0	0	0	0	0
Residential Burglary	1	0	0	0	1	0	2	0
Suspicious person/auto	15	12	13	10	25	9	84	14
Traffic Crashes	6	11	10	5	7	1	40	7
Traffic Stops/Surveys	64	41	45	39	59	41	289	48
Theft	1	4	1	3	1	0	10	2
# of IUCR crimes	18	18	13	14	19	5	87	15
IUCR Reportable %	5%	4%	3%	4%	4%	2%		4%
Village-wide								
Village-wide calls	66,174	' ' 	67,219	63,701	71,241	62,683	67,136	
Village-wide IUCR	3,465	3,531	3,391	3,175	2,914	2,959	3,239	
Village-wide %	5%	5%	5%	5%	4%	5%	5%	

*Thru 06/30/2019







Stonebrook Area Neighborhoods



Beat 74; 2019 Crimes January 1 – June 30, 2019

Offense #	Date	Time	Location	Offense Description
190033369	4/26/2019	20:24	FOXWORTH LN / N HUNT CLUB RD	BATTERY
190016506	2/27/2019	21:24	10xx SURREY CT	BURGLARY
190038141	5/12/2019	18:17	11xx PORTSMOUTH CIR	CREDIT CARD FRAUD
190003732	1/14/2019	10:52	HUNT CLUB RD / ORCHARD VALLEY	NO DRIVERS LICENSE
190028440	4/10/2019	0:00	HUNT CLUB RD / ORCHARD VALLEY	SUSPEND, REVOKE LICENSE







Stonebrook Area Neighborhoods



Questions and/or discussion









Ways to stay connected

- Nextdoor
- Connect CTY
- > Facebook



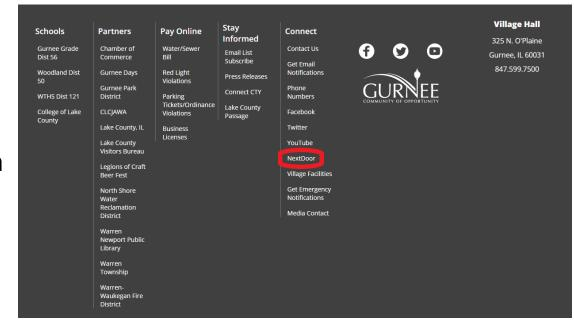






Nextdoor

- Visit Village of Gurnee website (gurnee.il.us)
- Scroll to the bottom of the page
- Under Connect, select "Nextdoor"
- Click on "Sign up for Nextdoor" on their home page





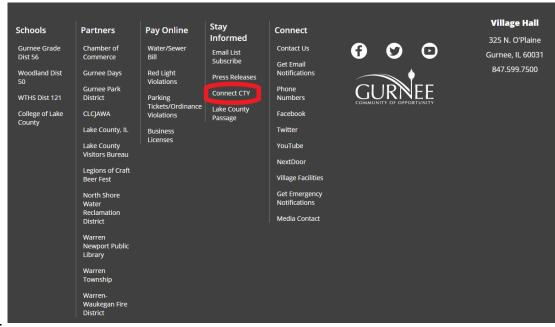






Connect CTY

- Visit Village of Gurnee website (gurnee.il.us)
- Scroll to the bottom of the page
- Under Stay Informed, select "Connect CTY"
- Sign in to your account or create a new one
- Jack Linehan can assist with login difficulties (847-599-7514)











Facebook

On Facebook, search @gurneepd











Cannabis Regulation Effective 01/01/20 Illinois House Bill 1438

- Signed into law on June 25, 2019
- Legalizes recreational use of cannabis for adults over 21
- Expands current medical licensing system
- Offers expungement for previous cannabis convictions
- Tax collection based on potency of cannabis and the type of product sold









Recreational Use

- Must be 21 years of age or older
- Possession limitations for Illinois residents
 - 30 grams of cannabis flower
 - 500 milligrams of THC in cannabis infused product
- Possession limitation for out-of-state residents
 - 15 grams of cannabis flower
 - 250 milligrams of THC in cannabis infused product









Recreational Use - Under 21 years old

- Possession is a civil law violation
- If in a motor vehicle at the time of possession
 - Secretary of State may suspend or revoke driving privileges
 - Parents or guardians who permit consumption by underage persons are subject to a Class A Misdemeanor and fines of at least \$500









Recreational Use

- Purchasing cannabis at dispensing organizations
 - Must show ID to confirm purchaser is 21
 - Anyone under 21 presenting a false ID or using someone else's ID may face:
 - Class A Misdemeanor
 - Driving privileges suspended or revoked









Recreational Possession In Public Spaces

- Possessing cannabis is NOT permitted while:
 - In a private vehicle, unless:
 - The cannabis is in a reasonably secured, sealed container, and inaccessible while the vehicle is moving
 - In a private residence that is used at any time to provide licensed child care or similar social service care









Recreational Use In Public Spaces

- <u>Using</u> cannabis is *NOT* permitted while:
 - In any motor vehicle
 - In any public place
 - In a private residence that is used at any time to provide licensed child care or similar social service care
 - In knowingly close physical proximity to anyone under 21 years of age who is not registered as a medical cannabis patient









Recreational Use

- Illinois law does NOT allow any person to engage in:
 - Smoking cannabis in any place where smoking is prohibited
 - Operating, navigating, or being in control of any motor vehicle
 - Giving cannabis to anyone who is not allowed to use cannabis under Illinois law









Recreational Use

- Employers can adopt a ZERO tolerance or drug free workplace policy
- Private businesses can restrict or prohibit use of cannabis on its property, such as Six Flags Great America or Gurnee Mills









Cannabis Regulation Fund Tax Distribution

- Tax revenue received will be distributed as follows:
 - 35% General Revenue Fund
 - 25% Restore Communities
 - 20% Department of Human Services (Drug Treatment)
 - 10% Budget Stabilization Fund
 - 8% Law Enforcement Local Government Fund
 - 2% Department of Human Services (Education)









Questions and/or discussion

Your next Neighborhood Watch meeting is scheduled for:

Wednesday, March 4, 2020







Stonebrook Area Neighborhoods



Officer JR Nauseda

Phone: 847-599-7000 (24 hour)

Voicemail: 847-599-7157

Email: jnauseda@police.gurnee.il.us

Officer Shawn Gaylor

Phone: 847-599-7000 (24 hour)

Voicemail: 847-599-7124

Email: sgaylor@police.gurnee.il.us

Officer Dion Snyder

Phone: 847-599-7000 (24 hour)

Voicemail: 847-599-7105

Email: dions@police.gurnee.il.us



